
| Name of Fieldworker & Date of AuditJimmy Lennon: July 2005Name of GraveyardOld GraveyardDedicationNot KnownTownlandArdagh DemesneParishArdagh, Elphin & Kilmore (C of I) and Ardagh & Clonmacnoise (R.C.)CountyLongfordNearest National Primary National Secondary or Regional Road.R393Current StatusClosedGraveyard DescriptionChurch ruins with a lot of ivy. Boxed, flat and upright memorials. One grave is reputed to hold the remains of 'Big Pat Farrell' a leader of the insurgents at the battle of Granard where he was killed in Sept. 1798DenominationRC & C of IPlace of WorshipNoPattern DayNoOwnerC of INumber of inscriptionRerd. Patrick Farrell Dn. of Ardagh dited March 1733 aged 84 years.Date of oldest inscriptionSarah Quinn, Bohermore dited 21st of Nov. 1893 aged 91 years.Access:PrivateAccess FormGravelGateways & StillesOne entrance only via narrow wrought iron gate in the tall section of the boundary walls of stone with an iron rail moundary of the section to the northBoundary conditionGoodTerrainMixedGrowth of vegetationOvergrownOvergrownOvergrown <th colspan="2">Araugh at Oia Charch of Ireana</th> | Araugh at Oia Charch of Ireana | |
|---|---------------------------------------|--|
| Dedication Not known Townland Ardagh Demesne Parish Ardagh, Elphin & Kilmore (C of I) and Ardagh & Clonmacnoise (R.C.) County Longford Nearest National Primary National Secondary or Regional Road. R393 Current Status Closed Graveyard Description Church ruins with a lot of ivy. Boxed, flat and upright memorials. One grave is reputed to hold the remains of 'Big Pat Farrell' a leader of the insurgents at the battle of Granard where he was killed in Sept. 1798 Denomination RC & C of I Place of Worship No Pattern Day No Owner C of I Number of inscribed memorials 95 Date of latest inscription Revd. Patrick Farrell Dn. of Ardagh died March 1733 aged 84 years. Date of latest inscription Sarah Quinn, Bohermore died 21 st of Nov. 1893 aged 91 years. Access: Private Access: Form Gravel Gateways & Stiles One entrance only via narrow wrought iron gate in the tall section of the boundary wall Wheelchair Access No Parking Space None Pathways Small area of path from the road entrance to the church r | | |
| Townland Ardagh Demesne Parish Ardagh Diocese Ardagh, Elphin & Kilmore (C of I) and Ardagh & Clonmacnoise (R.C.) County Longford Nearest National Primary National Secondary or Regional Road. R393 Current Status Closed Graveyard Description Church ruins with a lot of ivy. Boxed, flat and upright memorials. One grave is reputed to hold the remains of 'Big Pat Farrell' a leader of the insurgents at the battle of Granard where he was killed in Sept. 1798 Denomination RC & C of I Place of Worship No Owner C of I Number of inscribed memorials 95 Date of oldest inscription Sarah Quinn, Bohermore died 21 st of Nov. 1893 aged 91 years. Access: Private Access Form Gravel Gateways & Stiles One entrance only via narrow wrought iron gate in the tall section of the boundary wall Wheelchair Access No Parking Space None Parking Space None Parking Space None Parking Space None Pathways Small area of path from the road entrance net horth hor or and entrance to the church ruins Boundary ro | | |
| Parish Ardagh Diocese Ardagh, Elphin & Kilmore (C of I) and Ardagh & Clonmacnoise (R.C.) County Longford Nearest National Primary National Secondary or Regional Road. R393 Current Status Closed Graveyard Description Church ruins with a lot of ivy. Boxed, flat and upright memorials. One grave is reputed to hold the remains of 'Big Pat Farrell' a leader of the insurgents at the battle of Granard where he was killed in Sept. 1798 Denomination RC & C of I Place of Worship No Pattern Day No Owner C of 1 Number of inscribed memorials 95 Date of latest inscription Sarah Quinn, Bohermore died 21st of Nov. 1893 aged 94 years. Access: Private Access: Private Access No Parking Space Non Parking Space Non Parking Space None Par | Dedication | Not known |
| DioceseArdagh, Elphin & Kilmore (C of I) and Ardagh & Clonmacnoise (R.C.)CountyLongfordNearest National Primary National Secondary or Regional Road.R393Current StatusClosedGraveyard DescriptionChurch ruins with a lot of ivy. Boxed, flat and upright memorials. One grave is reputed to hold the remains of 'Big Pat Farrell' a leader of the insurgents at the battle of Granard where he was killed in Sept. 1798DenominationRC & C of IPlace of WorshipNoOwnerC of INumber of inscribed memorials95Date of oldest inscriptionSarah Quinn, Bohermore died 21st of Nov. 1893 aged 91 years.Access:PrivateAccess FormGravelGateways & StilesOne entrance only via narrow wrought iron gate in the tall section of the boundary wallWheelchair AccessNoPathysSmall area of path from the road entrance to the church ruinsBoundary TypeBoundary walls of stone with an iron rail mourth mourthBoundary ConditionGoodTerrainMixedGravell ConditionFairHistorical Ruins or ArtefactsChurch ruins, Fetherston grave plot and | Townland | Ardagh Demesne |
| Ardagh & Clonmacnoise (R.C.)CountyLongfordNearest National Primary NationalR393Secondary or Regional Road.ClosedCurrent StatusClosedGraveyard DescriptionChurch ruins with a lot of ivy. Boxed, flat and upright memorials. One grave is reputed to hold the remains of 'Big Pat Farrell' a leader of the insurgents at the battle of Granard where he was killed in Sept. 1798DenominationRC & C of IPlace of WorshipNoOwnerC of INumber of inscribed memorials95Date of oldest inscriptionSarah Quinn, Bohermore died 21st of Nov. 1893 aged 91 years.Date of latest inscriptionSarah Quinn, Bohermore died 21st of Nov. 1893 aged 91 years.AccessPrivateAccess FormGravelGateways & StilesOne entrance only via narrow wrought iron gate in the tall section of the boundary wallWheelchair AccessNoParking SpaceNonePathysSmall area of path from the road entrance to the church ruinsBoundary YIpeBoundary walls of stone with an iron rail mounted on part of the section to the northBoundary conditionGoodTerrainMixedGrowth of vegetationOvergrownOvergal conditionFairHistorical Ruins or ArtefactsChurch ruins, Fetherston grave plot and | Parish | Ardagh |
| CountyLongfordNearest National Primary National Secondary or Regional Road.R393Current StatusClosedGraveyard DescriptionChurch ruins with a lot of ivy. Boxed, flat and upright memorials. One grave is reputed to hold the remains of "Big Pat Farrell" a leader of the insurgents at the battle of Granard where he was killed in Sept. 1798DenominationRC & C of IPlace of WorshipNoPattern DayNoOwnerC of INumber of inscribed memorials95Date of oldest inscriptionRevd. Patrick Farrell Dn. of Ardagh died March 1733 aged 84 years.Date of latest inscriptionSarah Quinn, Bohermore died 21st of Nov. 1893 aged 91 years.Access:PrivateAccess:One entrance only via narrow wrought iron gate in the tall section of the boundary wallWheelchair AccessNoParking SpaceNonePathwaysSmall area of path from the road entrance to the church ruinsBoundary TypeBoundary walls of stone with an iron rail mounted on part of the section to the northBoundary conditionGoodTerrainMixedGrowth of vegetationOvergrownOvergrownOvergrownOvergrownOvergrownOvergrownOvergrown | Diocese | Ardagh, Elphin & Kilmore (C of I) and |
| Nearest National Primary National Secondary or Regional Road.R393Current StatusClosedGraveyard DescriptionChurch ruins with a lot of ivy. Boxed, flat and upright memorials. One grave is reputed to hold the remains of 'Big Pat Farrell' a leader of the insurgents at the battle of Granard where he was killed in Sept. 1798DenominationRC & C of IPlace of WorshipNoPattern DayNoOwnerC of INumber of inscribed memorials95Date of oldest inscriptionRevd. Patrick Farrell Dn. of Ardagh died March 1733 aged 84 years.Date of latest inscriptionSarah Quinn, Bohermore died 21st of Nov. 1893 aged 91 years.Access:PrivateAccess FormGravelGateways & StilesOne entrance only via narrow wrought iron gate in the tall section of the boundary wallWheelchair AccessNoParking SpaceNonePathwaysSmall area of path from the road entrance to the church ruinsBoundary TypeBoundary walls of stone with an iron rail mounted on part of the section to the northBoundary conditionGoodTerrainMixedGrowth of vegetationOvergrownOvergrownOvergrownOvergrownOvergrown | | Ardagh & Clonmacnoise (R.C.) |
| Secondary or Regional Road.ClosedCurrent StatusClosedGraveyard DescriptionChurch ruins with a lot of ivy. Boxed, flat and upright memorials. One grave is reputed to hold the remains of 'Big Pat Farrell' a leader of the insurgents at the battle of Granard where he was killed in Sept. 1798DenominationRC & C of IPlace of WorshipNoPattern DayNoOwnerC of INumber of inscribed memorials95Date of oldest inscriptionRevd. Patrick Farrell Dn. of Ardagh died March 1733 aged 84 years.Date of latest inscriptionSarah Quinn, Bohermore died 21st of Nov. 1893 aged 91 years.Access:PrivateAccess FormGravelGateways & StilesOne entrance only via narrow wrought iron gate in the tall section of the boundary wallWheelchair AccessNoParking SpaceNonePathwaysSmall area of path from the road entrance to the church ruinsBoundary TypeBoundary walls of stone with an iron rail mounted on part of the section to the northBoundary conditionGoodTerrainMixedGrowth of vegetationOvergrownOverall conditionFairHistorical Ruins or ArtefactsChurch ruins, Fetherston grave plot and | County | Longford |
| Current StatusClosedGraveyard DescriptionChurch ruins with a lot of ivy. Boxed, flat and upright memorials. One grave is reputed to hold the remains of 'Big Pat Farrell' a leader of the insurgents at the battle of Granard where he was killed in Sept. 1798DenominationRC & C of IPlace of WorshipNoPattern DayNoOwnerC of INumber of inscribed memorials95Date of oldest inscriptionRevd. Patrick Farrell Dn. of Ardagh died March 1733 aged 84 years.Date of latest inscriptionSarah Quinn, Bohermore died 21st of Nov. 1893 aged 91 years.Access:PrivateAccess:PrivateGateways & StilesOne entrance only via narrow wrought iron gate in the tall section of the boundary wallWheelchair AccessNonePatking SpaceNonePatking SpaceNonePathwaysSmall area of path from the road entrance to the church ruinsBoundary TypeBoundary walls of stone with an iron rail mounted on part of the section to the northBoundary conditionGoodTerrainMixedGrowth of vegetationOvergrownOverglu conditionFairHistorical Ruins or ArtefactsChurch ruins, Fetherston grave plot and | 5 | R393 |
| Graveyard DescriptionChurch ruins with a lot of ivy. Boxed, flat and upright memorials. One grave is reputed to hold the remains of 'Big Pat Farrell' a leader of the insurgents at the battle of Granard where he was killed in Sept. 1798DenominationRC & C of IPlace of WorshipNoPattern DayNoOwnerC of INumber of inscribed memorials95Date of oldest inscriptionRevd. Patrick Farrell Dn. of Ardagh died March 1733 aged 84 years.Date of latest inscriptionSarah Quinn, Bohermore died 21st of Nov. 1893 aged 91 years.Access:PrivateAccess FormGravelGateways & StilesOne entrance only via narrow wrought iron gate in the tall section of the boundary wallWheelchair AccessNoPathwaysSmall area of path from the road entrance to the church ruinsBoundary TypeBoundary walls of stone with an iron rail mounted on part of the section to the northBoundary conditionGood TerrainMixedGrowth of vegetationOvergrownOvergrownOverglu conditionFairHistorical Ruins or ArtefactsChurch ruins, Fetherston grave plot and | Secondary or Regional Road. | |
| and upright memorials. One grave is reputed to hold the remains of 'Big Pat Farrell' a leader of the insurgents at the battle of Granard where he was killed in Sept. 1798DenominationRC & C of IPlace of WorshipNoPattern DayNoOwnerC of INumber of inscribed memorials95Date of oldest inscriptionRevd. Patrick Farrell Dn. of Ardagh died March 1733 aged 84 years.Date of latest inscriptionSarah Quinn, Bohermore died 21st of Nov. 1893 aged 91 years.Access:PrivateAccess FormGrave1Gateways & StilesOne entrance only via narrow wrought iron gate in the tall section of the boundary wallWheelchair AccessNoPathmapsSmall area of path from the road entrance to the church ruinsBoundary TypeBoundary walls of stone with an iron rail mounted on part of the section to the northBoundary conditionGoodOvergrownOvergrownOvergrownOvergrownOvergrownOvergrown | Current Status | Closed |
| Place of WorshipNoPattern DayNoOwnerC of INumber of inscribed memorials95Date of oldest inscriptionRevd. Patrick Farrell Dn. of Ardagh died March 1733 aged 84 years.Date of latest inscriptionSarah Quinn, Bohermore died 21st of Nov. 1893 aged 91 years.Date of latest inscriptionSarah Quinn, Bohermore died 21st of Nov. 1893 aged 91 years.Access:PrivateAccess FormGravelGateways & StilesOne entrance only via narrow wrought iron gate in the tall section of the boundary wallWheelchair AccessNoParking SpaceNonePathwaysSmall area of path from the road entrance to the church ruinsBoundary TypeBoundary walls of stone with an iron rail mounted on part of the section to the northBoundary conditionGoodTerrainMixedGrowth of vegetationOvergrownOvergll conditionFairHistorical Ruins or ArtefactsChurch ruins, Fetherston grave plot and | Graveyard Description | and upright memorials. One grave is reputed to hold the remains of 'Big Pat Farrell' a leader of the insurgents at the battle of Granard where he was killed in |
| Pattern DayNoOwnerC of INumber of inscribed memorials95Date of oldest inscriptionRevd. Patrick Farrell Dn. of Ardagh died March 1733 aged 84 years.Date of latest inscriptionSarah Quinn, Bohermore died 21st of Nov. 1893 aged 91 years.Access:PrivateAccess: FormGravelGateways & StilesOne entrance only via narrow wrought iron gate in the tall section of the boundary wallWheelchair AccessNoParking SpaceNonePathwaysSmall area of path from the road entrance to the church ruinsBoundary TypeBoundary walls of stone with an iron rail mounted on part of the section to the northBoundary conditionGoodTerrainMixedGrowth of vegetationOvergrownOverall conditionFairHistorical Ruins or ArtefactsChurch ruins, Fetherston grave plot and | Denomination | RC & C of I |
| OwnerC of INumber of inscribed memorials95Date of oldest inscriptionRevd. Patrick Farrell Dn. of Ardagh died March 1733 aged 84 years.Date of latest inscriptionSarah Quinn, Bohermore died 21st of Nov. 1893 aged 91 years.Access:PrivateAccess:PrivateGateways & StilesOne entrance only via narrow wrought iron gate in the tall section of the boundary wallWheelchair AccessNoParking SpaceNonePathwaysSmall area of path from the road entrance to the church ruinsBoundary TypeBoundary walls of stone with an iron rail mounted on part of the section to the northBoundary conditionGoodTerrainMixedGrowth of vegetationOvergrownOverall conditionFairHistorical Ruins or ArtefactsChurch ruins, Fetherston grave plot and | Place of Worship | No |
| Number of inscribed memorials95Date of oldest inscriptionRevd. Patrick Farrell Dn. of Ardagh died March 1733 aged 84 years.Date of latest inscriptionSarah Quinn, Bohermore died 21st of Nov. 1893 aged 91 years.Access:PrivateAccess:PrivateGateways & StilesOne entrance only via narrow wrought iron gate in the tall section of the boundary wallWheelchair AccessNoParking SpaceNonePathwaysSmall area of path from the road entrance to the church ruinsBoundary TypeBoundary walls of stone with an iron rail mounted on part of the section to the northBoundary conditionGoodTerrainMixedGrowth of vegetationOvergrownOverall conditionFairHistorical Ruins or ArtefactsChurch ruins, Fetherston grave plot and | Pattern Day | No |
| Date of oldest inscriptionRevd. Patrick Farrell Dn. of Ardagh died March 1733 aged 84 years.Date of latest inscriptionSarah Quinn, Bohermore died 21st of Nov. 1893 aged 91 years.Access:PrivateAccess FormGravelGateways & StilesOne entrance only via narrow wrought iron gate in the tall section of the boundary wallWheelchair AccessNoParking SpaceNonePathwaysSmall area of path from the road entrance to the church ruinsBoundary TypeBoundary walls of stone with an iron rail mounted on part of the section to the northBoundary conditionGoodTerrainMixedGrowth of vegetationOvergrownOverall conditionFairHistorical Ruins or ArtefactsChurch ruins, Fetherston grave plot and | Owner | C of I |
| March 1733 aged 84 years.Date of latest inscriptionSarah Quinn, Bohermore died 21st of Nov. 1893 aged 91 years.Access:PrivateAccess FormGravelGateways & StilesOne entrance only via narrow wrought iron gate in the tall section of the boundary wallWheelchair AccessNoParking SpaceNonePathwaysSmall area of path from the road entrance to the church ruinsBoundary TypeBoundary walls of stone with an iron rail mounted on part of the section to the northBoundary conditionGoodTerrainMixedGrowth of vegetationOvergrownOverall conditionFairHistorical Ruins or ArtefactsChurch ruins, Fetherston grave plot and | Number of inscribed memorials | 95 |
| Nov. 1893 aged 91 years.Access:PrivateAccess FormGravelGateways & StilesOne entrance only via narrow wrought iron gate in the tall section of the boundary wallWheelchair AccessNoParking SpaceNonePathwaysSmall area of path from the road entrance to the church ruinsBoundary TypeBoundary walls of stone with an iron rail mounted on part of the section to the northBoundary conditionGoodTerrainMixedGrowth of vegetationOvergrownOverall conditionFairHistorical Ruins or ArtefactsChurch ruins, Fetherston grave plot and | Date of oldest inscription | ÷ č |
| Access FormGravelGateways & StilesOne entrance only via narrow wrought iron gate in the tall section of the boundary wallWheelchair AccessNoParking SpaceNonePathwaysSmall area of path from the road entrance to the church ruinsBoundary TypeBoundary walls of stone with an iron rail mounted on part of the section to the northBoundary conditionGoodTerrainMixedGrowth of vegetationOvergrownOverall conditionFairHistorical Ruins or ArtefactsChurch ruins, Fetherston grave plot and | Date of latest inscription | ~ * |
| Gateways & StilesOne entrance only via narrow wrought iron gate in the tall section of the boundary wallWheelchair AccessNoParking SpaceNonePathwaysSmall area of path from the road entrance to the church ruinsBoundary TypeBoundary walls of stone with an iron rail mounted on part of the section to the northBoundary conditionGoodTerrainMixedGrowth of vegetationOvergrownOverall conditionFairHistorical Ruins or ArtefactsChurch ruins, Fetherston grave plot and | Access: | Private |
| iron gate in the tall section of the boundary wallWheelchair AccessNoParking SpaceNonePathwaysSmall area of path from the road entrance to the church ruinsBoundary TypeBoundary walls of stone with an iron rail mounted on part of the section to the northBoundary conditionGoodTerrainMixedGrowth of vegetationOvergrownOverall conditionFairHistorical Ruins or ArtefactsChurch ruins, Fetherston grave plot and | Access Form | Gravel |
| Parking SpaceNonePathwaysSmall area of path from the road entrance to the church ruinsBoundary TypeBoundary walls of stone with an iron rail mounted on part of the section to the northBoundary conditionGoodTerrainMixedGrowth of vegetationOvergrownOverall conditionFairHistorical Ruins or ArtefactsChurch ruins, Fetherston grave plot and | Gateways & Stiles | iron gate in the tall section of the |
| PathwaysSmall area of path from the road entrance to the church ruinsBoundary TypeBoundary walls of stone with an iron rail mounted on part of the section to the northBoundary conditionGoodTerrainMixedGrowth of vegetationOvergrownOverall conditionFairHistorical Ruins or ArtefactsChurch ruins, Fetherston grave plot and | Wheelchair Access | No |
| PathwaysSmall area of path from the road entrance to the church ruinsBoundary TypeBoundary walls of stone with an iron rail mounted on part of the section to the northBoundary conditionGoodTerrainMixedGrowth of vegetationOvergrownOverall conditionFairHistorical Ruins or ArtefactsChurch ruins, Fetherston grave plot and | Parking Space | None |
| mounted on part of the section to the northBoundary conditionGoodTerrainMixedGrowth of vegetationOvergrownOverall conditionFairHistorical Ruins or ArtefactsChurch ruins, Fetherston grave plot and | Pathways | 1 |
| TerrainMixedGrowth of vegetationOvergrownOverall conditionFairHistorical Ruins or ArtefactsChurch ruins, Fetherston grave plot and | Boundary Type | mounted on part of the section to the |
| Growth of vegetationOvergrownOverall conditionFairHistorical Ruins or ArtefactsChurch ruins, Fetherston grave plot and | Boundary condition | Good |
| Overall conditionFairHistorical Ruins or ArtefactsChurch ruins, Fetherston grave plot and | Terrain | Mixed |
| Overall conditionFairHistorical Ruins or ArtefactsChurch ruins, Fetherston grave plot and | Growth of vegetation | Overgrown |
| , | · · · · · · · · · · · · · · · · · · · | |
| | Historical Ruins or Artefacts | • • |

County Longford Graveyard Inventory Ardagh at Old Church of Ireland

| Directional Signage and its condition | None |
|---|--|
| Information Panels and their condition | None |
| Signs of vandalism | None |
| Recorded in Irish Church Temporalities | No |
| Report for Period 1869-80 | |
| RMP Number | LFO-19-050 Church and Graveyard. |
| RPS Number | Not listed |
| Caretaker & contact number | No caretaker |
| Graveyard Committee & contact number | Tom Bannon, Cross, 043 75276. Ardagh Tidy Town. |
| Clergy & contact number | Rev. Canon A.W. Kingston. Tel. 0906438945 |
| Burial registers & their location and dates | Rev. Canon A.W. Kingston . & RCB Library Dublin. 01 4923979 R.C. Burial Registers Ardagh Parochial House 043- 75006 |
| Published references & location | Topographical Dictionary of Ireland Vol. 1 Samuel Lewis. History of the County Longford By James P. Farrell. 1891. Irish Countryside Buildings Shaffrey Dr. Sean Ó Cianáin Field Notes Available at Local Studies Section Longford Library HQ. |
| Memorial inscription documentation Location of transcripts | Jimmy Lennon (Rough Proof Only) Curracreehan and Ardagh Heritage Centre, Ardagh, Co. Longford. |



Entrance



Church



Church Interior



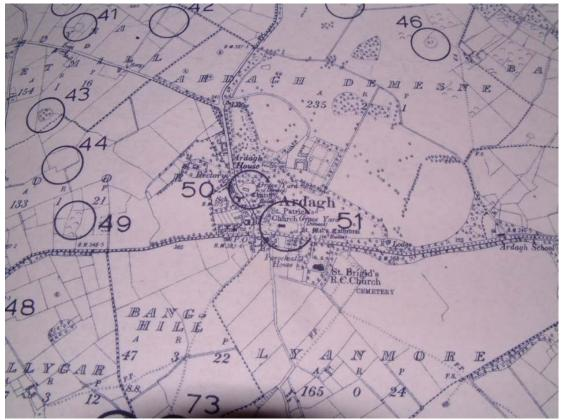
Boundary



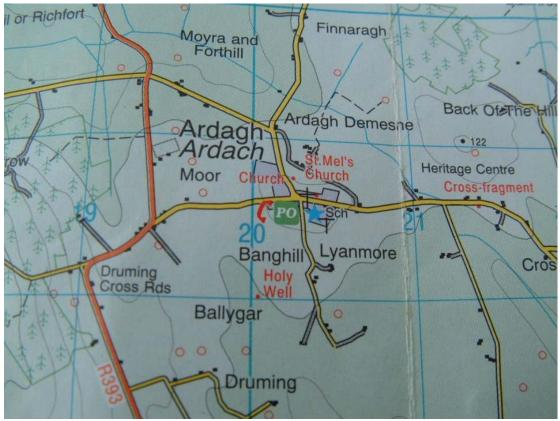
Boundary



Inscribed Memorial



RMP Map



Discovery Map