County Longford Graveyard Inventory

	raveyard Inventory
Name of Fieldworker & Date of Audit	Jimmy Lennon: July 2005
Name of Graveyard	Tubberpatrick
Dedication	Saint Patrick
Townland	Cornacullew
Parish	Dromard
Diocese	Ardagh & Clonmacnoise
County	Longford
Nearest National Primary National	R198
Secondary or Regional Road	
Current Status	Partly closed
Graveyard Description	Unplanned layout. Flat and upright
	memorials
Denomination	RC
Place of Worship	No
Pattern Day	No
Owner	Longford County Council
Number of inscribed memorials	204
Date of oldest inscription	Jacobus Farrel 1670
Date of latest inscription	Johnny Conefry, Cammagh, died 14 <sup>th</sup>
	Aug. 2002
Access	Public
Access Form	Grass
Gateways & Stiles	2 smallish wrought iron gates at either
-	end of Graveyard. 1 stone stile
Wheelchair Access	Limited
Parking Space	Limited, no designated spaces.
Pathways	None
Boundary Type	Stonewall around by the road, inside of
	Graveyard raised to the level of the
	boundary wall. Rest of the boundary
	consists of mesh wire fence strengthened
	in sections with tall evergreen hedge or
	trees.
Boundary condition	Good
Terrain	Mixed
Growth of vegetation	Well maintained
Overall condition	Good
Historical Ruins or Artefacts	Listed below; Ecclesiastical remains,
	burial mound, graveyard, holy well (next
	field). Grave of General George Blake
	(1798) Stations of the Cross from Penal
	period and a belfry of modern vintage.
Directional Signage and its condition	Yes, Good
Information Panels and their condition	Yes, Good
Signs of vandalism	None
Area Engineer	Longford County Council
	Sanitary and Environment Dept.
	Tel. 043- 43356

Recorded in Irish Church Temporalities	Yes
Commission Report for Period 1869-80	
RMP Number	LFO02-00603 Graveyard possible
	LFO02-006 Ecclesiastical remains
	LFO02-00601 Holy Well
	LFO02-00602.Burial Mound possible
RPS Number	Not listed
Caretaker & contact number	Peter Cosgrove 049-433 5445 & Bridie
	Kiernan 049 –433 5494
Graveyard Committee & contact number	Peter Cosgrove 049-433 5445 & Bridie
	Kiernan 049 –433 5494
Clergy & contact number	Rev. Eamon Corkery Saint Mary's
	Legga, Moyne, Co. Longford. 049 433
	5248
Burial registers & their location and dates	4/2/1968 to 17/11/1992
	Available at Local Studies Section
	Longford Library HQ.
Published references & location	From the Well of Saint Patrick
	James McNerney
	Available at Local Studies Section
	Longford Library HQ.
Memorial inscription documentation	North Longford Community
	Development Association
Location of transcripts	Available at Local Studies Section
	Longford Library HQ.

Tubberpatrick Cemetery



**One of the Entrance Gates** 



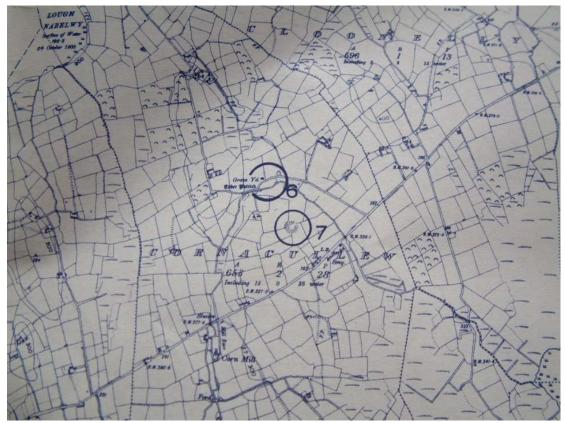
**Another Entrance Gate** 



Stile



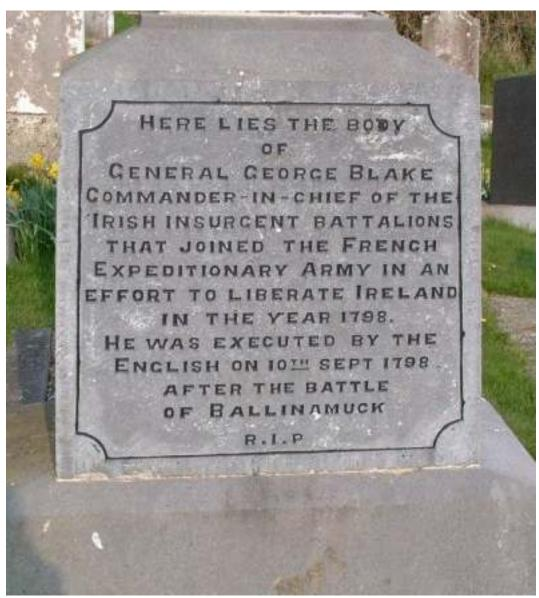
Overview of a section of the Cemetery




RMP Map.



General Blake's Grave



**Inscription on General Blake's Memorial** 



Signs



**Stations of the Cross** 



Saint Patrick's Well



'Close-up' of Well



Section of Boundary Wall.



**Another Section of Boundary Wall**